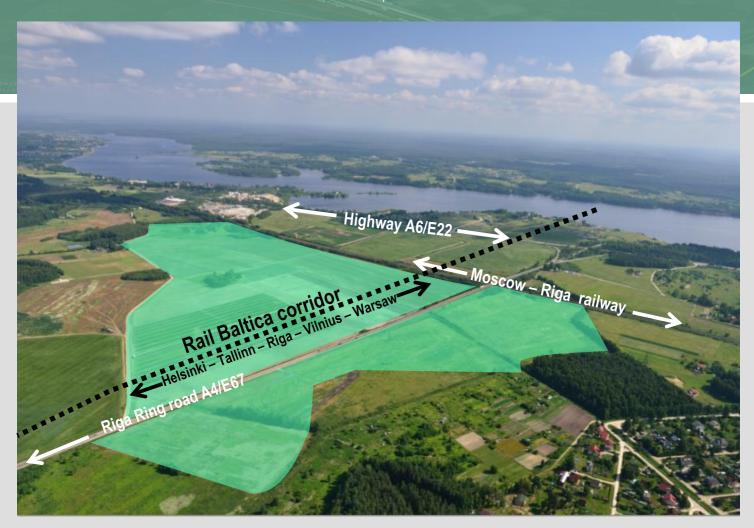


# Salaspils Intermodal

SALASPILS, LATVIA



#### **TOTAL LAND AREA**

97 ha

## **FUNCTIONAL ZONING**

Commercial development (logistics, trade, offices)

### **DISTANCES TO**

Via Baltica Highway	crossing
Riga City Center	5 km
Riga International Airport	32 km
Riga See Port	16 km

#### **PRICE**

Upon request

#### **KEY BENEFITS**

- Vast electric capacities available (Riga Hydroelectric Power Plant in proximity)
- Development opportunity next to the planned Rail Baltica Intermodal Terminal - key project in the EU's new TEN-T core network connecting Baltic States to the Central and Western Europe
- Excellent location intersection of national standard railway and high speed Rail Baltica, on Via Baltica the Highway
- Good accessibility direct railroad and motorway access to the site



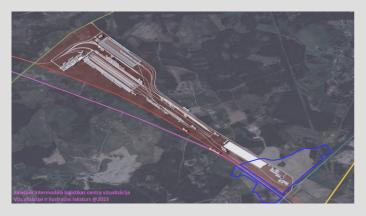
## Salaspils Intermodal

SALASPILS, LATVIA

#### RAIL BALTICA INTERMODAL LOGISTICS TERMINAL

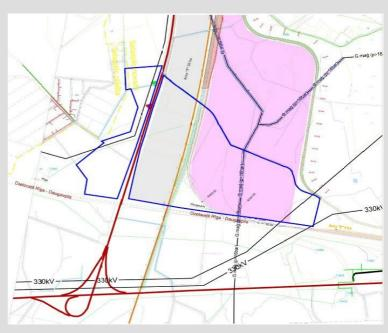






/Illustrative images of Rail Baltica Intermodal Logistics Terminal in Salaspils/

### PLANNED TERRITORY ZONING



- Intermodal Logistics Terminal territory
- DOMUSS/NCH property

Currently Latvian Ministry of transport develops Local plan for Intermodal logistics terminal area, with the aim to provide the basis for territory development. The Local plan will be based on AECOM research.

## SIA DOMUSS KELNES STREET 1, RIGA

LV-1014, LATVIA PHONE +371 28660033

E-MAIL: MAIRITA.ZVINE@DOMUSS.LV

